

## **Notice to Mariners-Initial Maritime Safety Information**

Marine Operations: Leask Marine Ltd

Organisation submitting information and for whom the work is being conducted.

**Contact Details:** 

Operations Director - Oliver Bethwaite.

Office – 01856 874725 Mobile 07966 228 830

Project Manager - William Dempster

Mobile 07949 410 771

**Details of the works programme** 

Title: Scapa Flow Temporary Duct Storage

**Dates:** 16-01-2025 to 16-04-2025

**Vessel Operation on**site: C-Spartan

C- Odyssey





**Location:** Scapa Flow: Bay of Deepdale

Operation Summary: Temporary storage of 1 duct will be inspected weekly.

Proposed Vessel movements

Orkney Harbours will be notified of all operations and movements.

Details of any areas to be avoided:

Vessels are requested to maintain a minimum distance of 500m from the box created from the coordinates stated.

Details of lights,

Marker buoys are marked with the Colour yellow - flash yellow light – 1 FY5s –

Light range 1nm.

buoys, and other navigational aids

Mooring buoys will have one marker light attached 2 lights in total.


A4 buoys with reflective SOLAS tape will be installed every 140m along the

length of the duct a total of six.

Instructions to vessels:

Vessels involved will be keeping continuous listening watch on Channel 16 and 6 and will display appropriate lights and marks as required by the

International Rules for Preventing Collisions at Sea. Mariners are requested to give the area a wide berth.



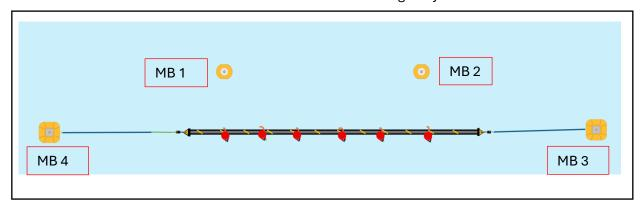


## **Positions of the Asset:**

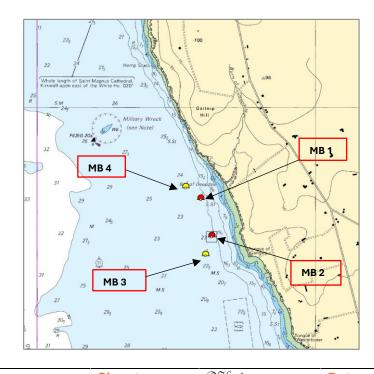
Coordinates for the area are stated in table 1.1.

Mooring Buoy	Lat/ Long	Easting	Northing
		WGS 84 UTMZone:30	
MB 1	58°55.317'N, 2°57.649'W	502256E	6531363
MB 2	58°55.037'N, 2°57.491'W	502408	6530845
MB 3	58°54.900'N, 2°57.582'W	502321	6530589
MB 4	58°55.402'N, 2°57.868'W	502046	6531522

Table 1.1- Coordinates of Mooring buoys



Note: Only one duct at the site



Name: D Koshy Signature: D Koshy Date: 16/01/2025

